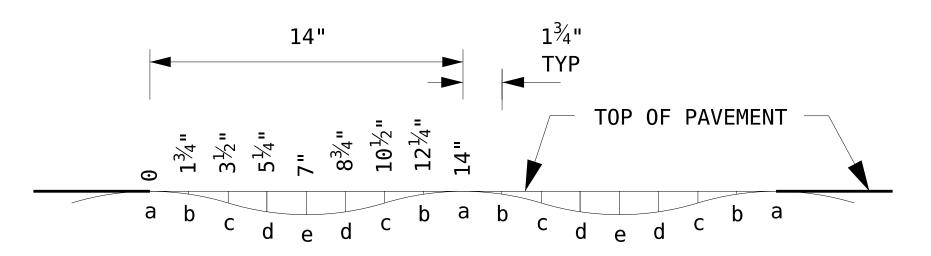
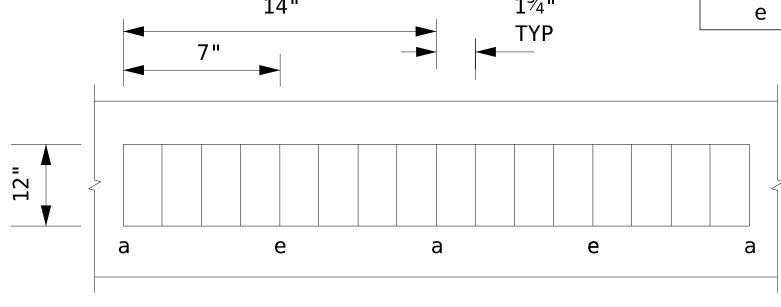


CENTERLINE RUMBLE STRIP (SINUSOIDAL)



PROFILE

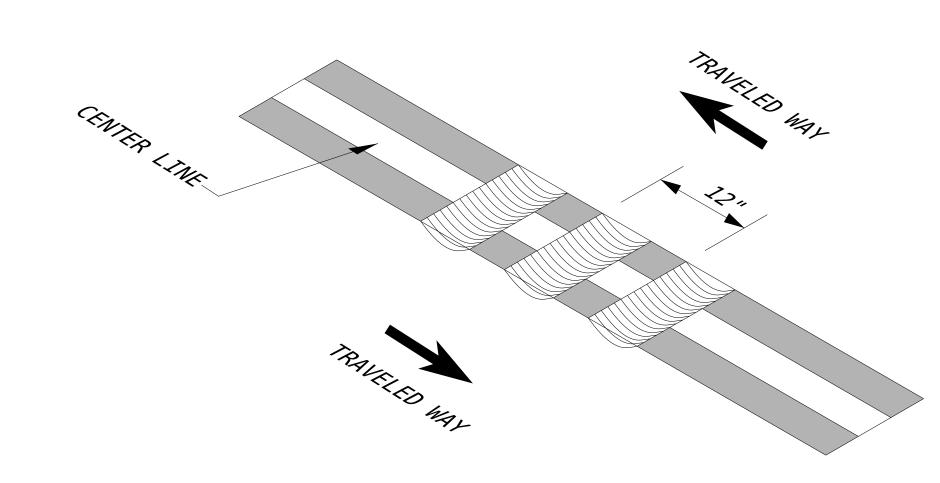
DEPTH (IN)			
LOCATION INCHES			
а	1/16"		
b	5/32"		
С	9⁄ ₃₂ "		
d	7/16"		
е	1/2 "		



SINUSOIDAL RUMBLE STRIP

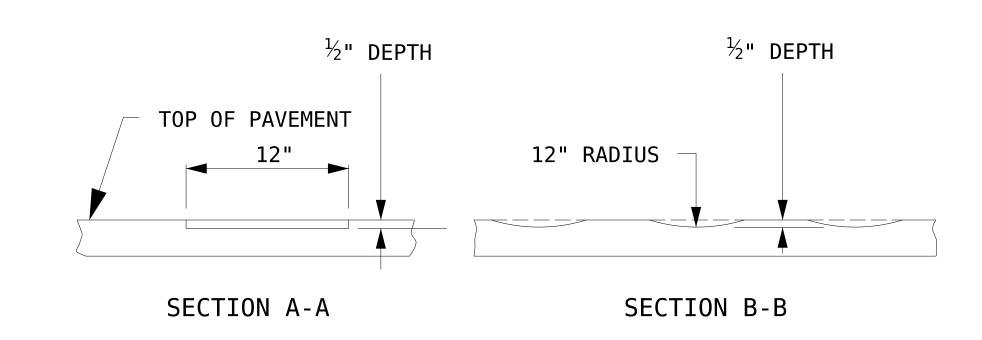
DETAILS OF PATTERN

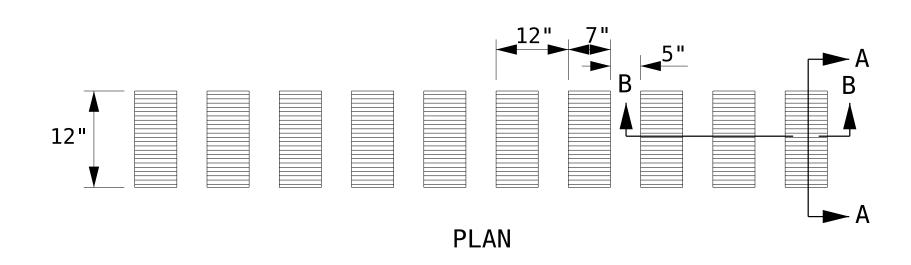
PLAN



TIER 2, 3, 4 UNDIVIDED HIGHWAYS

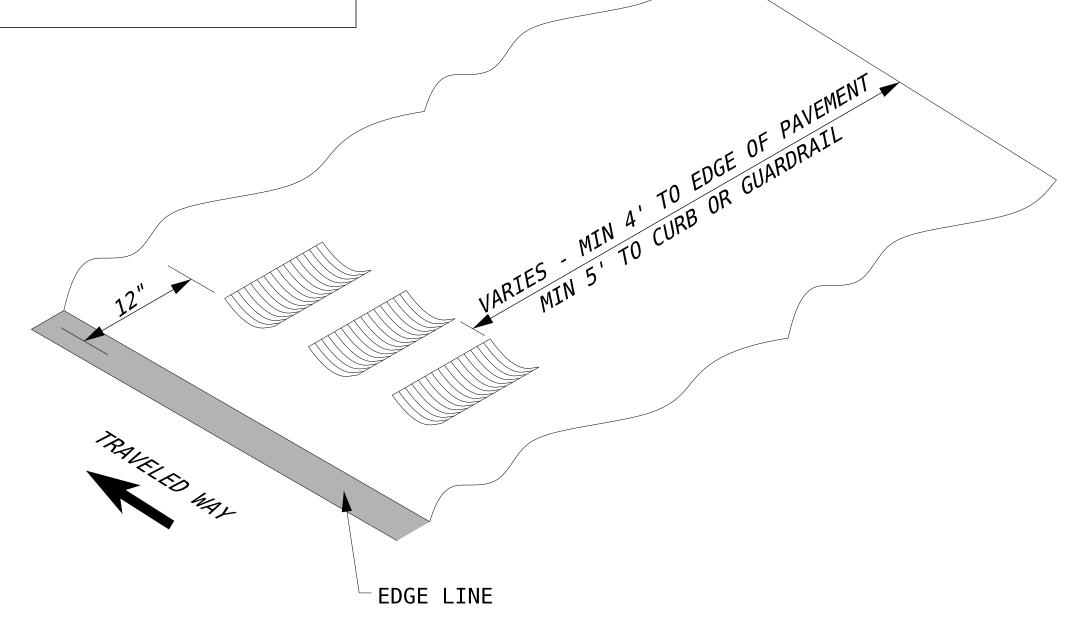
CENTERLINE RUMBLE STRIP (CORRUGATED)





CORRUGATED RUMBLE STRIP

DETAILS OF PATTERN



SHOULDER RUMBLE STRIP

(CORRUGATED)

NOTES FOR UNDIVIDED HIGHWAYS

- 1. INSTALL MILLED RUMBLE STRIPS IN ACCORDANCE WITH THE CONTRACT DOCUMENTS, THE CURRENT NHDOT RUMBLE STRIP GUIDELINES FOUND ON THE NHDOT WEBSITE, AND THE DETAIL AND LAYOUT SHEETS.
- 2. CENTERLINE AND SHOULDER RUMBLE STRIPS SHALL BE DISCONTINUED 30 FEET BEFORE AT GRADE BRIDGES AND WILL RESUME 30 FEET AFTER.
- 3. CENTERLINE AND SHOULDER RUMBLE STRIPS SHALL BE DISCONTINUED AT INTERSECTIONS AS SHOWN ON THE RUMBLE STRIP LAYOUT SHEETS.
- 4. CENTERLINE RUMBLE STRIPS SHALL BE DISCONTINUED AT TWO-WAY-LEFT-TURN LANES.
- 5. CENTERLINE AND SHOULDER RUMBLE STRIPS SHALL BE DISCONTINUED AT MAJOR DRIVEWAYS, SIMILAR TO THE INTERSECTION RUMBLE STRIP DETAILS. CENTERLINE AND SHOULDER RUMBLE STRIPS SHALL NOT BE DISCONTINUED AT LOW VOLUME DRIVEWAYS.
- 6. CENTERLINE RUMBLE STRIPS SHALL BE CONTINUED THROUGH ALL PASSING ZONES USING THE SINUSOIDAL PATTERN.
- 7. SHOULDER RUMBLE STRIPS SHALL HAVE ONE 12 FOOT GAP EVERY 60 FEET (48 FEET SHOULDER RUMBLE STRIP INCLUDING 12 FOOT GAP). BREAKS IN SHOULDER RUMBLE STRIPS TAKEN FOR MAJOR DRIVEWAYS AND SIDE ROADS MAY SATISFY THIS REQUIREMENT.
- 8. RUMBLE STRIPS ON TIER 2, 3 AND 4 DIVIDED HIGHWAYS SHALL BE INSTALLED PER THE DETAILS ON THE UNDIVIDED HIGHWAYS SHEETS.

STATE OF NEW HAMPSHIRE SPECIAL DETAILS					
DEPARTMENT OF TRANSPORTATION	BUREAU OF HIGHWAY DESIGN				
UNDIVIDED HIGHWAYS (1 OF 4) RUMBLE STRIP DETAILS					

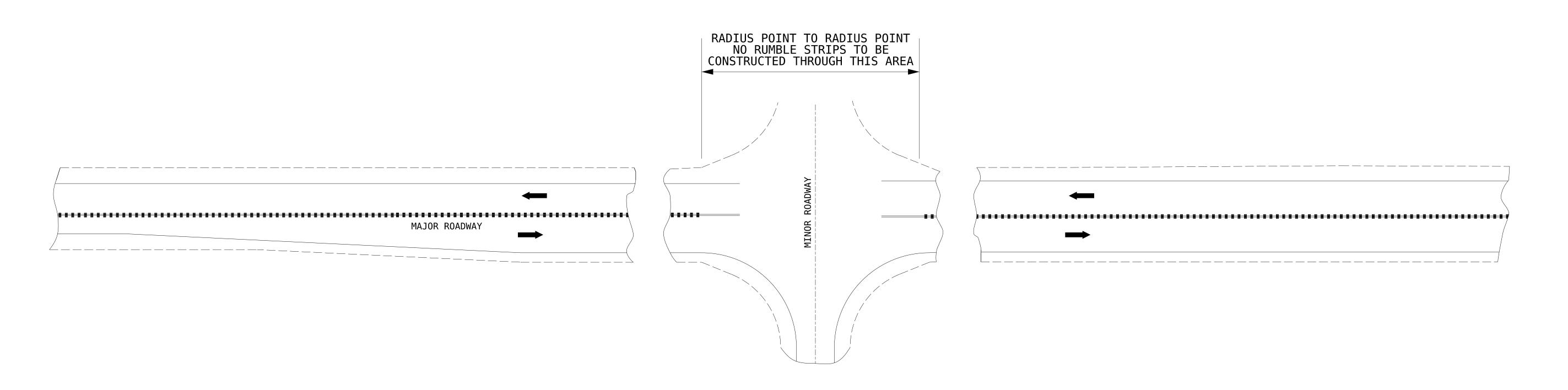
EDGE OF PAVEMENT,

FACE OF CURB/GUARDRAIL

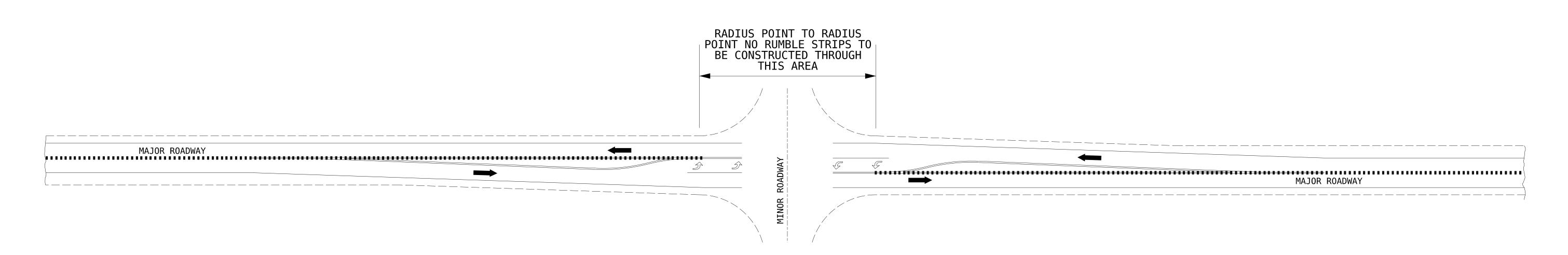
NOT TO SCALE

REVISION DATE	MODEL	DGN	STATE PROJECT NO.	SHEET NO.	TOTAL SHEET
L1/23/2022	RumbleStrip-1	sd-rs-undiv-02232024	=	1	4

TIER 2, 3, 4 UNDIVIDED HIGHWAYS



TYPICAL INTERSECTION



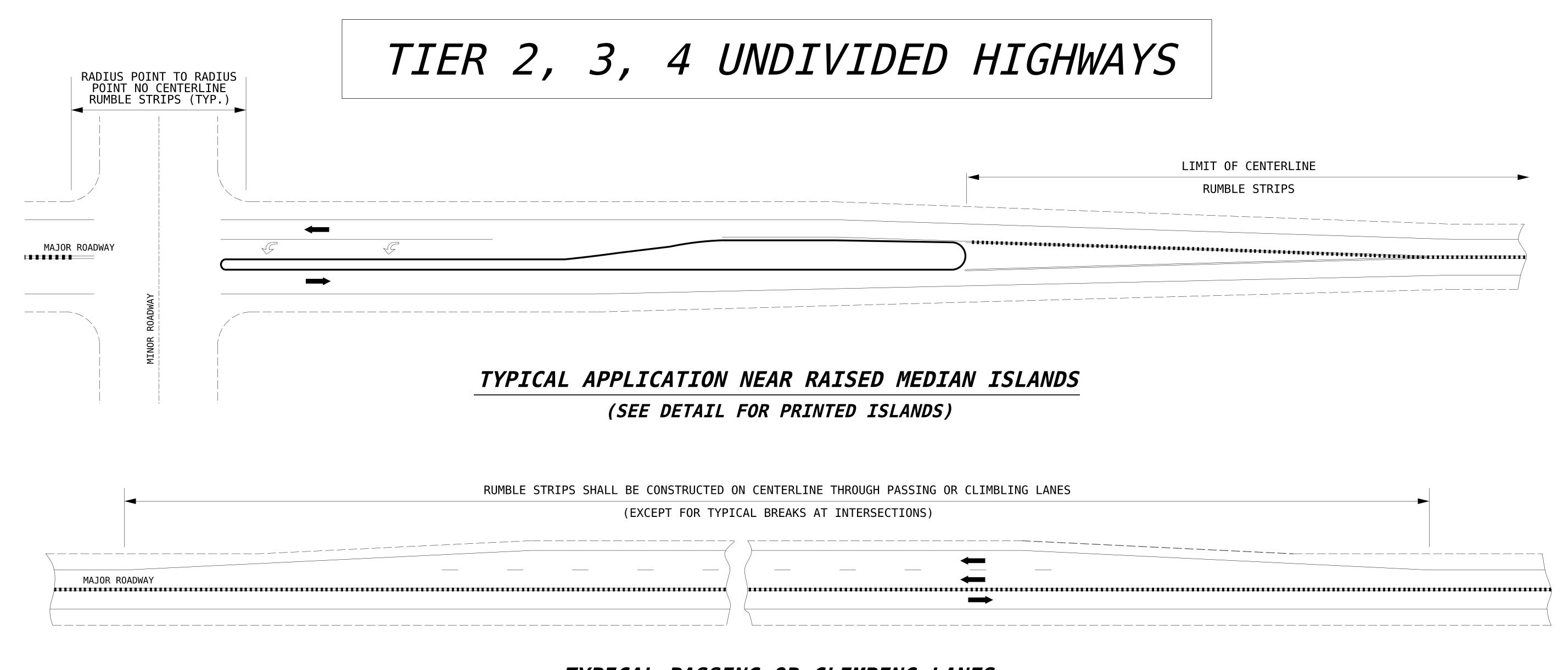
TYPICAL INTERSECTION WITH LEFT TURN LANE AND PAINTED ISLANDS (SEE DETAIL FOR RAISED MEDIAN ISLANDS)

STATE OF NEW HAMPSHIRE					
SPECIAL	DETA	AILS			
DEPARTMENT OF TRANSPORTATION	0	BUREAU OF HIGHWAY DESIGN			
UNDIVIDED HIGHWAYS (2 OF 4)					

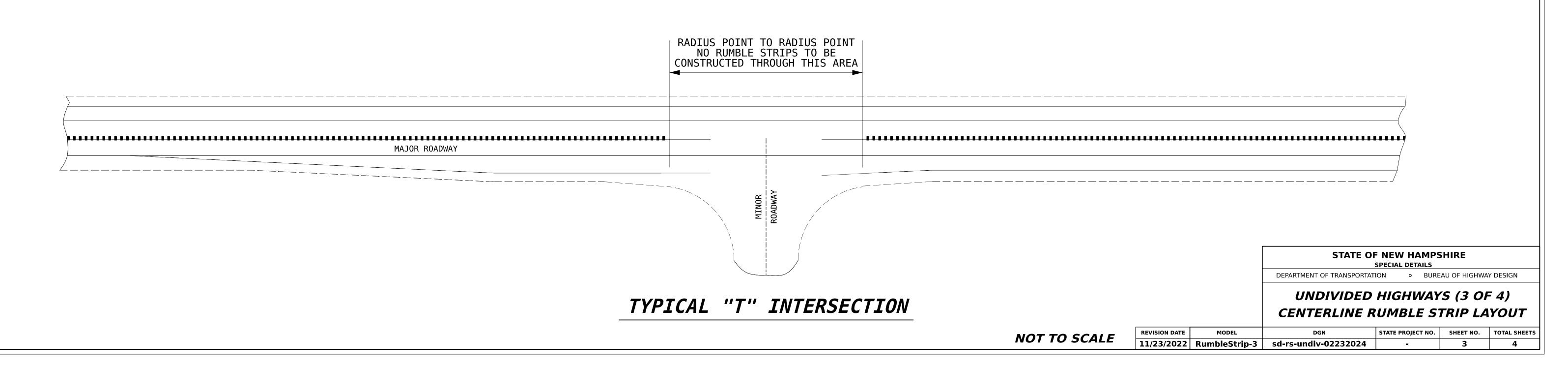
UNDIVIDED HIGHWAYS (2 OF 4)
CENTERLINE RUMBLE STRIP LAYOUT

NOT TO SCALE

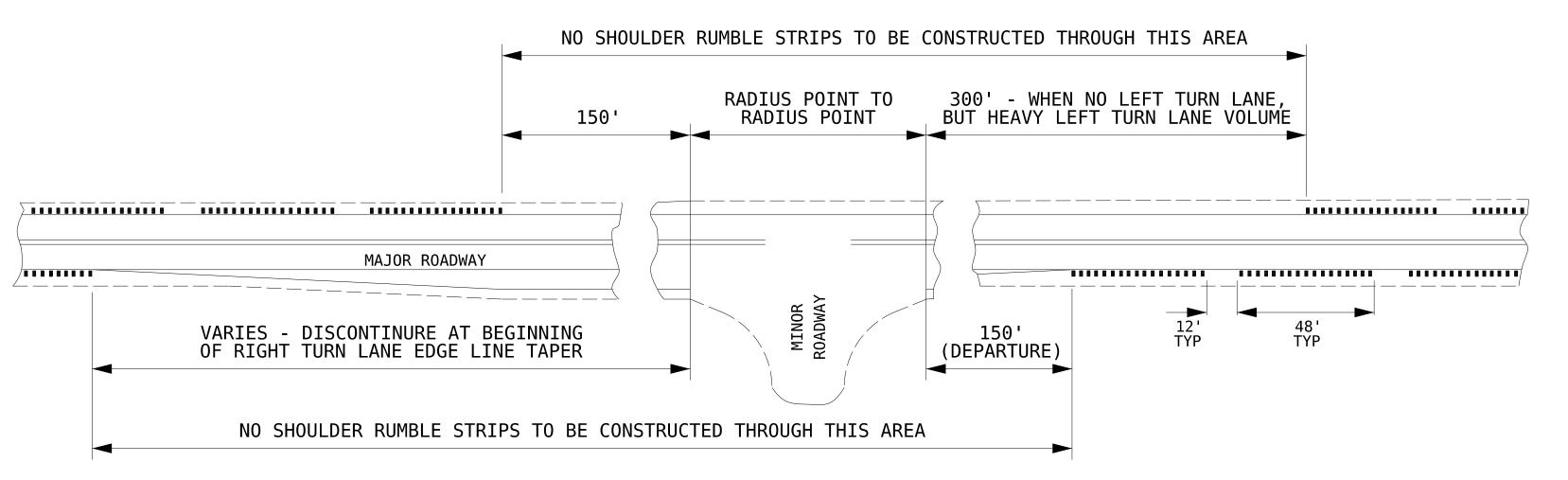
REVISION DATE	MODEL	DGN	STATE PROIECT NO.	SHEET NO.	TOTAL SHEETS
			31/412 1 140,201 1101		101/12 01112110
11/23/2022	RumbleStrip-2	sd-rs-undiv-02232024	-	2	4



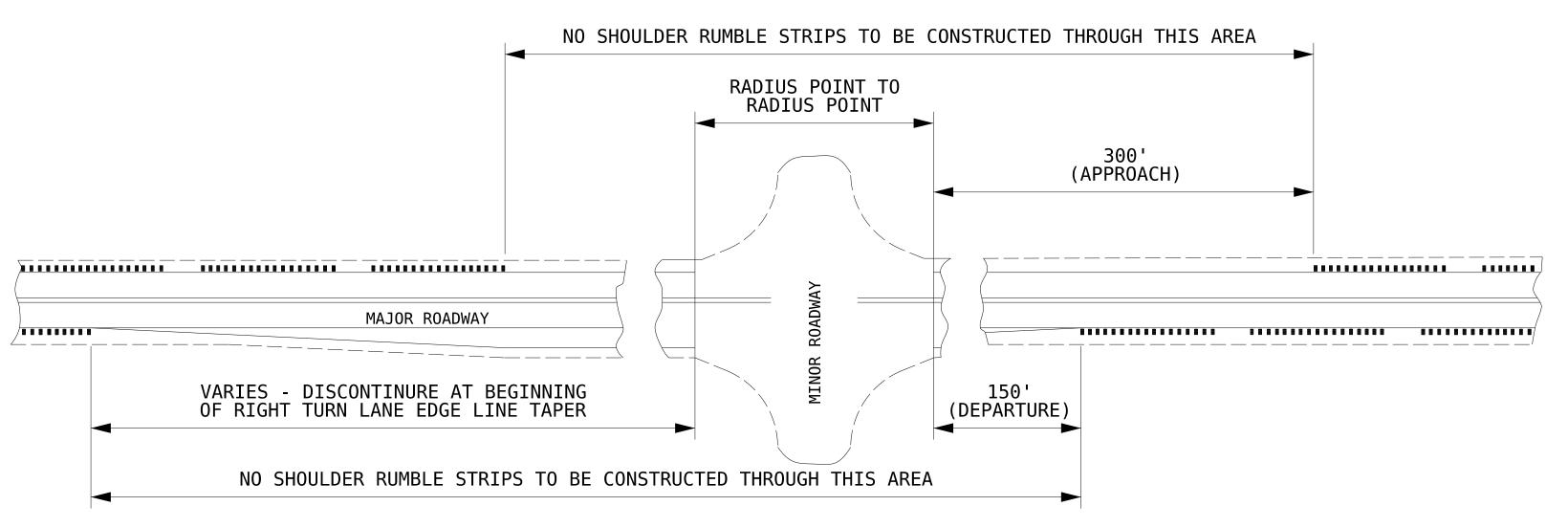
TYPICAL PASSING OR CLIMBING LANES



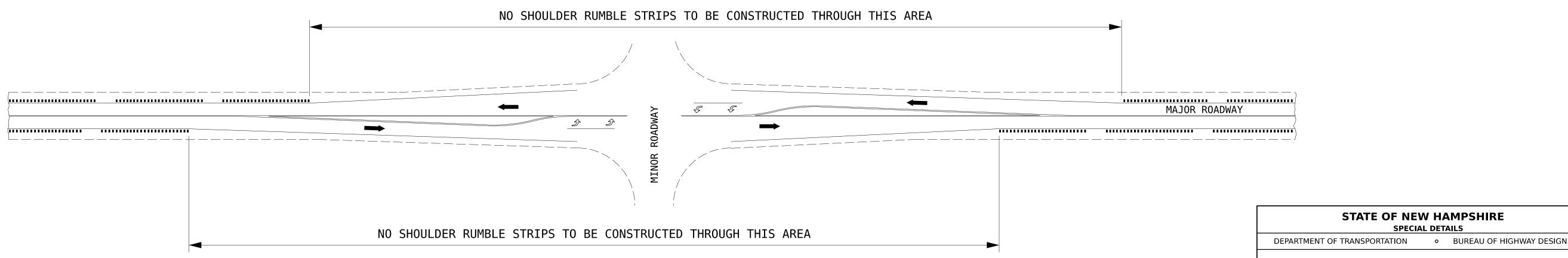
TIER 2, 3, 4 UNDIVIDED HIGHWAYS



TYPICAL "T" INTERSECTION



TYPICAL INTERSECTION



TYPICAL INTERSECTION WITH LEFT TURN LANES

UNDIVIDED HIGHWAYS (4 OF 4) SHOULDER RUMBLE STRIP LAYOUT

STATE OF NEW HAMPSHIRE

NOT TO SCALE 11/

REVISION DATE	MODEL	DGN	STATE PROJECT NO.	SHEET NO.	TOTAL SHEETS
1/23/2022	RumbleStrip-4	sd-rs-undiv-02232024	-	4	4